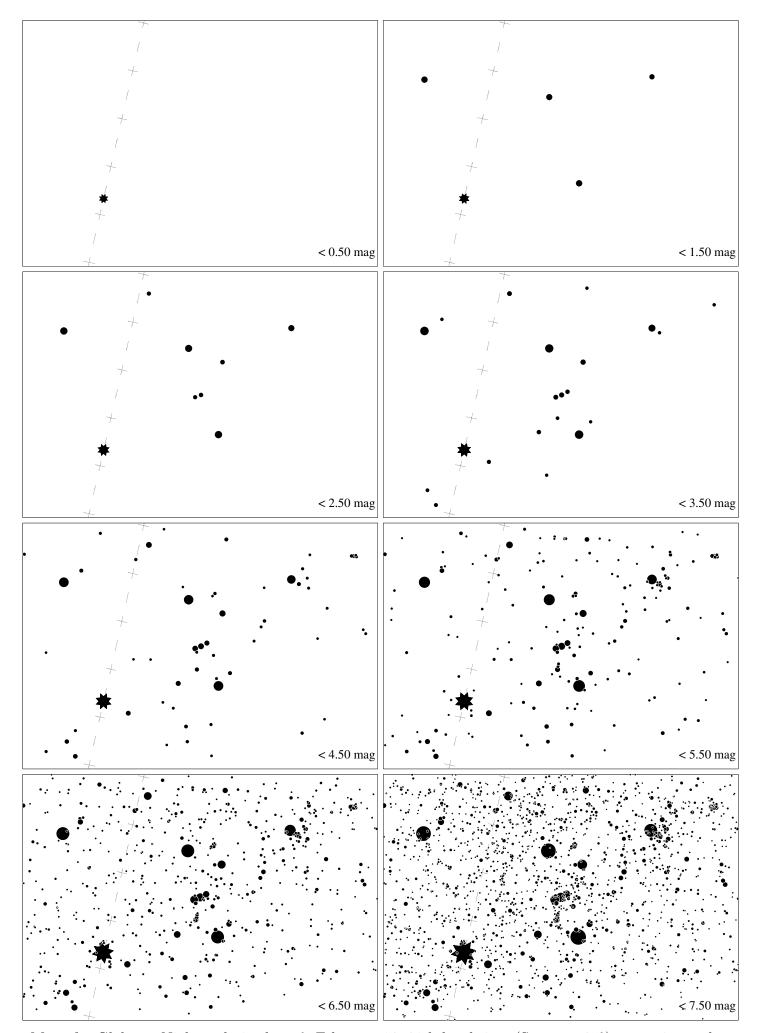
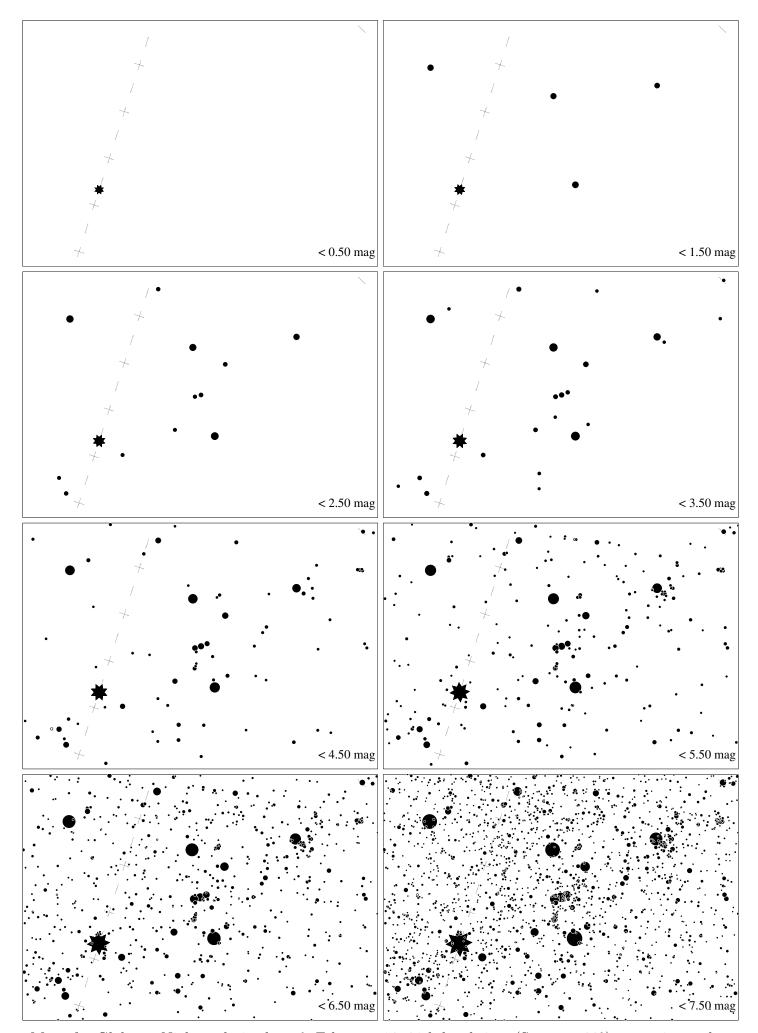


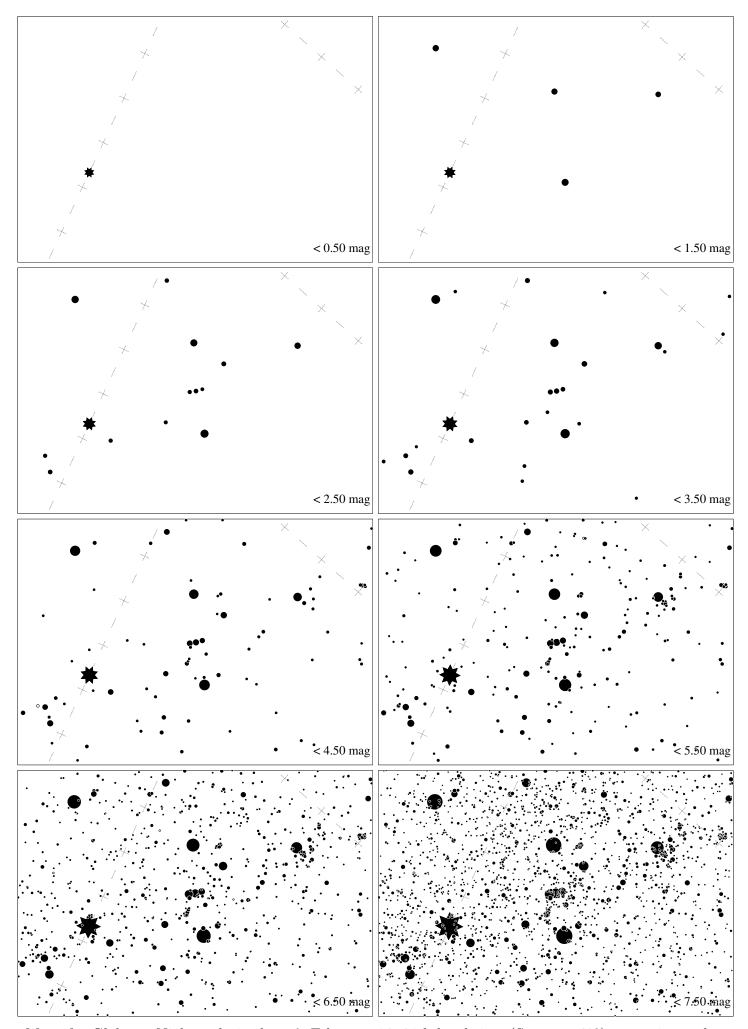
Maps for Globe at Night at latitude 60° , February 16, 21 h local time (Sun at -30°), assuming rather transparent air. Lines from N(E,S,W) to zenith shown (crosses each 10°). Orion's belt is 19° to the right from S, at 27° height. The brightest star is Sirius. Map vertical size is 50° . Jan Hollan, CzechGlobe



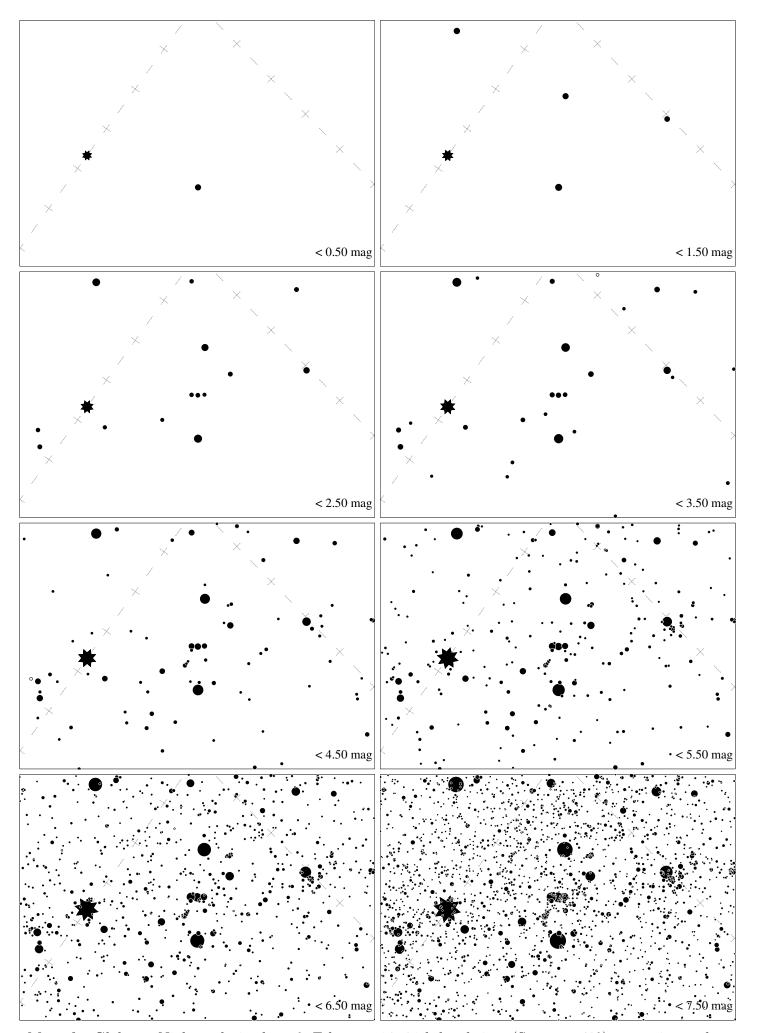
Maps for Globe at Night at latitude 50° , February 16, 21 h local time (Sun at -35°), assuming rather transparent air. Lines from N(E,S,W) to zenith shown (crosses each 10°). Orion's belt is 21° to the right from S, at 37° height. The brightest star is Sirius. Map vertical size is 50° . Jan Hollan, CzechGlobe



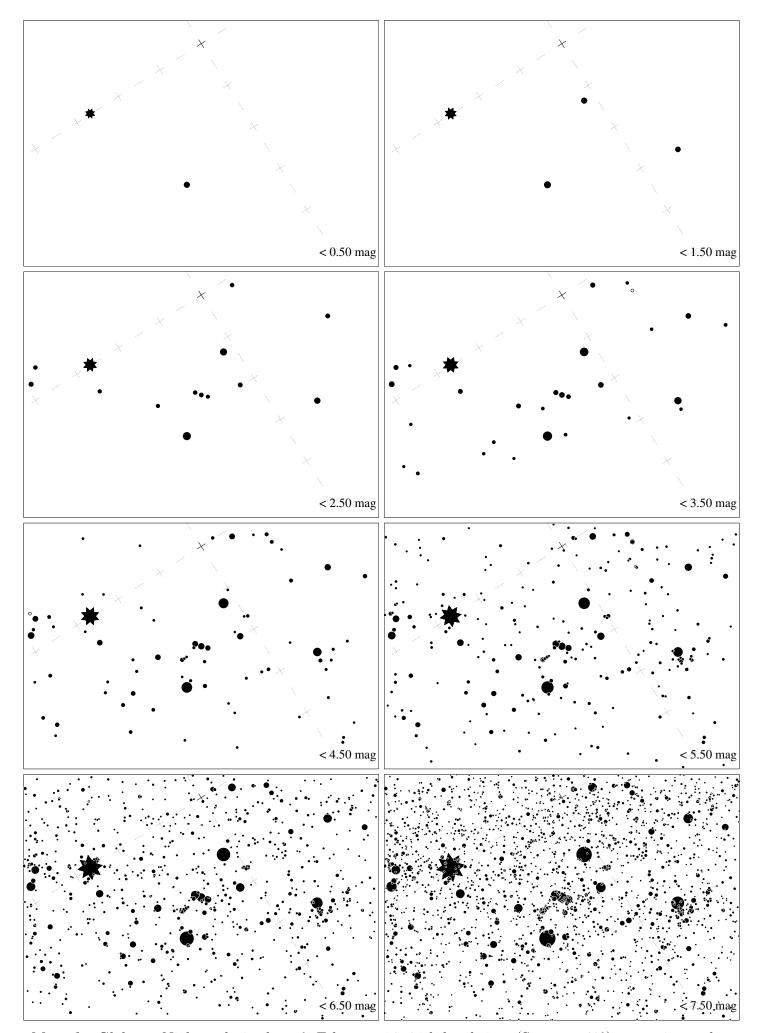
Maps for Globe at Night at latitude 40° , February 16, 21 h local time (Sun at -39°), assuming rather transparent air. Lines from N(E,S,W) to zenith shown (crosses each 10°). Orion's belt is 25° to the right from S, at 46° height. The brightest star is Sirius. Map vertical size is 50° . Jan Hollan, CzechGlobe



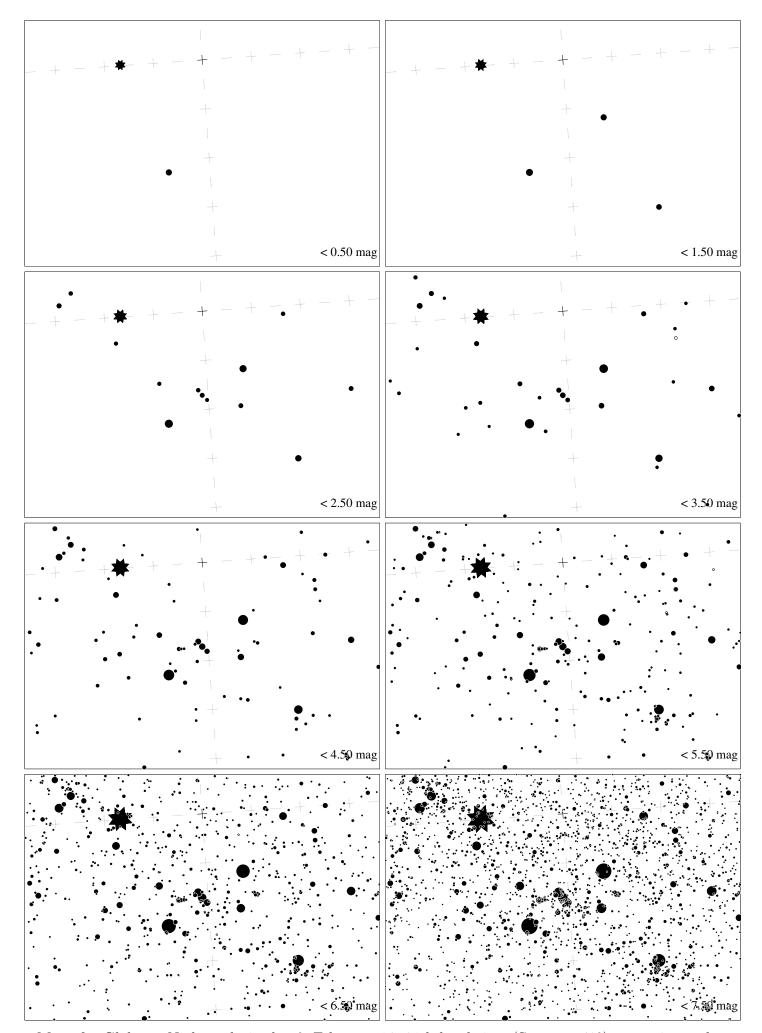
Maps for Globe at Night at latitude 30° , February 16, 21 h local time (Sun at -42°), assuming rather transparent air. Lines from N(E,S,W) to zenith shown (crosses each 10°). Orion's belt is 31° to the right from S, at 55° height. The brightest star is Sirius. Map vertical size is 50° . Jan Hollan, CzechGlobe



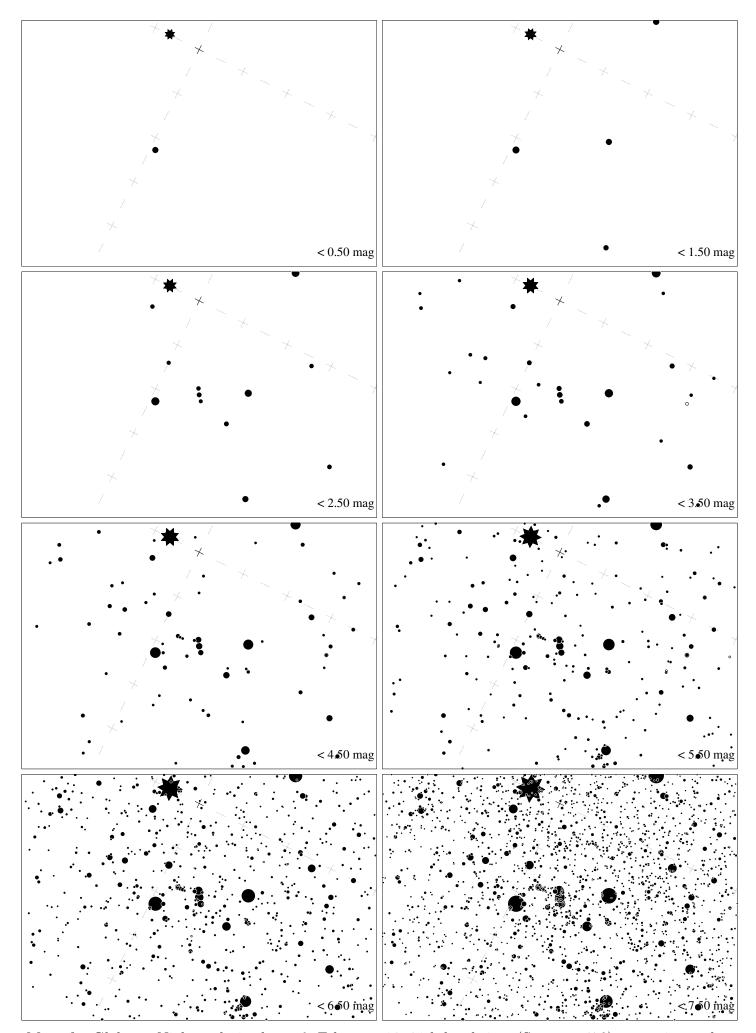
Maps for Globe at Night at latitude 20° , February 16, 21 h local time (Sun at -43°), assuming rather transparent air. Lines from N(E,S,W) to zenith shown (crosses each 10°). Orion's belt is 40° to the right from S, at 63° height. The brightest star is Sirius. Map vertical size is 50° . Jan Hollan, CzechGlobe



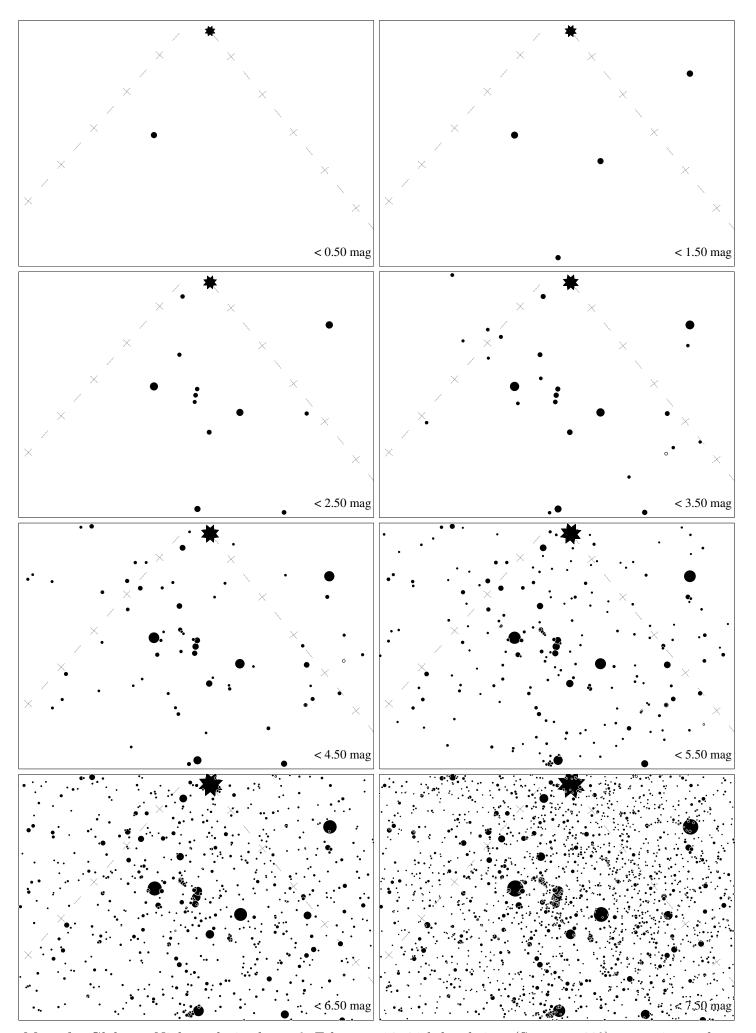
Maps for Globe at Night at latitude 10° , February 16, 21 h local time (Sun at -42°), assuming rather transparent air. Lines from N(E,S,W) to zenith shown (crosses each 10°). Orion's belt is 58° to the right from S, at 70° height. The brightest star is Sirius. Map vertical size is 50° . Jan Hollan, CzechGlobe



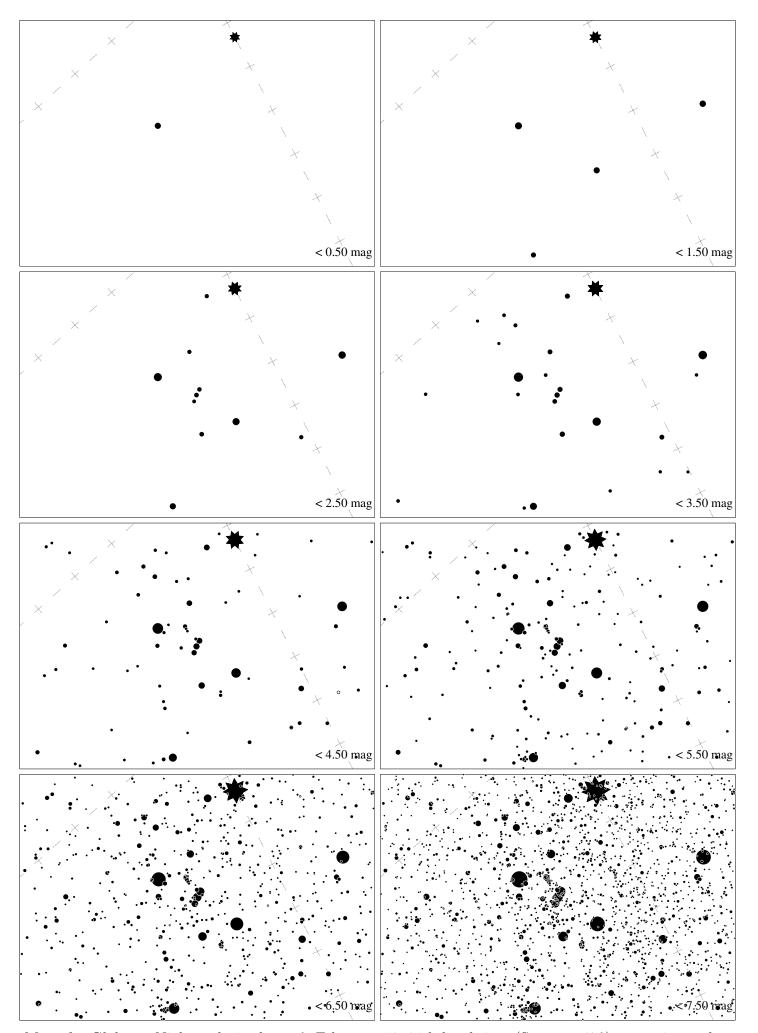
Maps for Globe at Night at latitude 0° , February 16, 21 h local time (Sun at -40°), assuming rather transparent air. Lines from N(E,S,W) to zenith shown (crosses each 10°). Orion's belt is 86° to the right from S, at 73° height. The brightest star is Sirius. Map vertical size is 50° . Jan Hollan, CzechGlobe



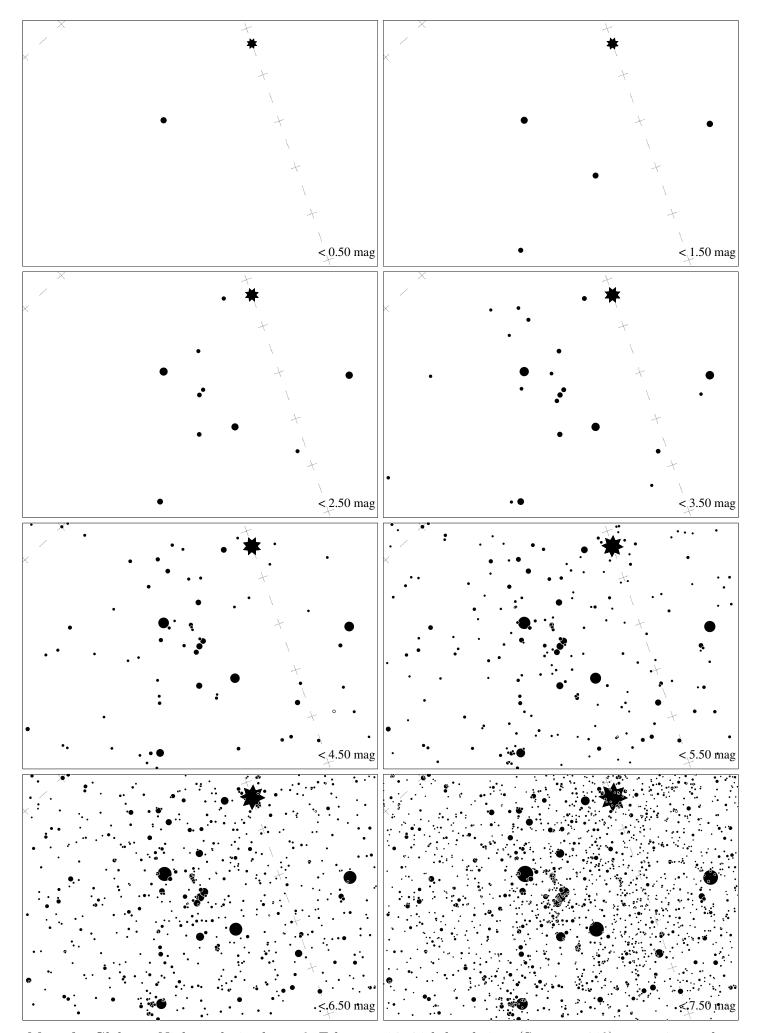
Maps for Globe at Night at latitude -10° , February 16, 21 h local time (Sun at -37°), assuming rather transparent air. Lines from N(E,S,W) to zenith shown (crosses each 10°). Orion's belt is 64° to the left from N, at 71° height. The brightest star is Sirius. Map vertical size is 50° . Jan Hollan, CzechGlobe



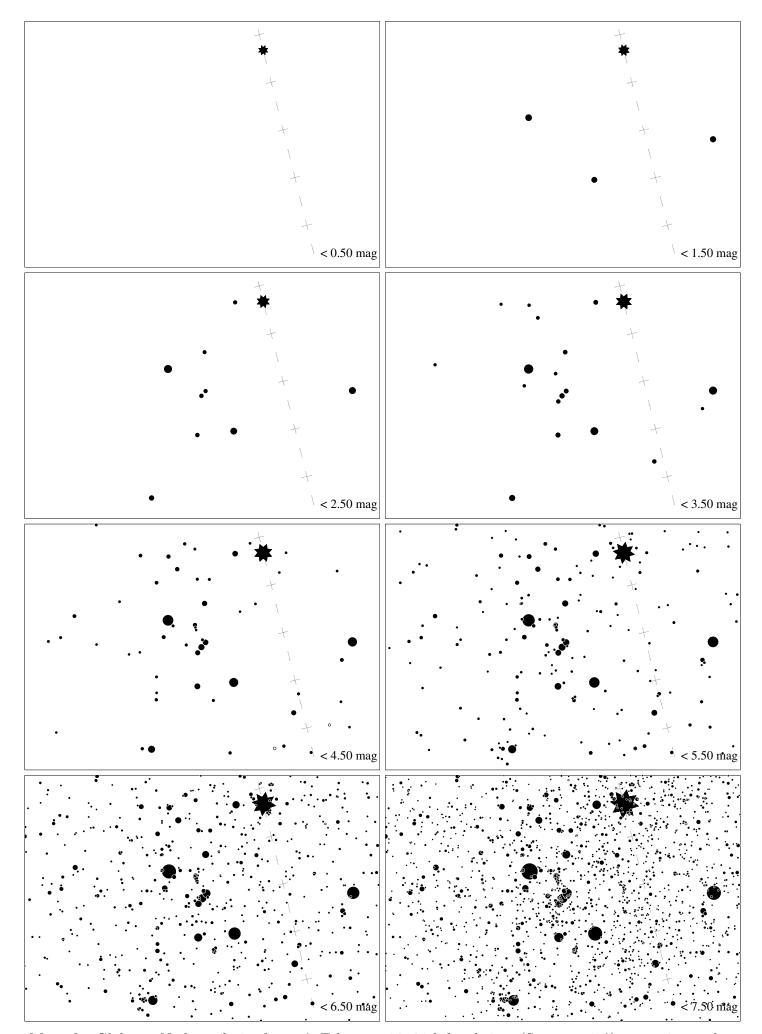
Maps for Globe at Night at latitude -20° , February 16, 21 h local time (Sun at -32°), assuming rather transparent air. Lines from N(E,S,W) to zenith shown (crosses each 10°). Orion's belt is 44° to the left from N, at 65° height. The brightest star is Sirius. Map vertical size is 50° . Jan Hollan, CzechGlobe



Maps for Globe at Night at latitude -30° , February 16, 21 h local time (Sun at -27°), assuming rather transparent air. Lines from N(E,S,W) to zenith shown (crosses each 10°). Orion's belt is 33° to the left from N, at 57° height. The brightest star is Sirius. Map vertical size is 50° . Jan Hollan, CzechGlobe



Maps for Globe at Night at latitude -40° , February 16, 21 h local time (Sun at -21°), assuming rather transparent air. Lines from N(E,S,W) to zenith shown (crosses each 10°). Orion's belt is 26° to the left from N, at 48° height. The brightest star is Sirius. Map vertical size is 50° . Jan Hollan, CzechGlobe



Maps for Globe at Night at latitude -50° , February 16, 21 h local time (Sun at -15°), assuming rather transparent air. Lines from N(E,S,W) to zenith shown (crosses each 10°). Orion's belt is 22° to the left from N, at 39° height. The brightest star is Sirius. Map vertical size is 50° . Jan Hollan, CzechGlobe