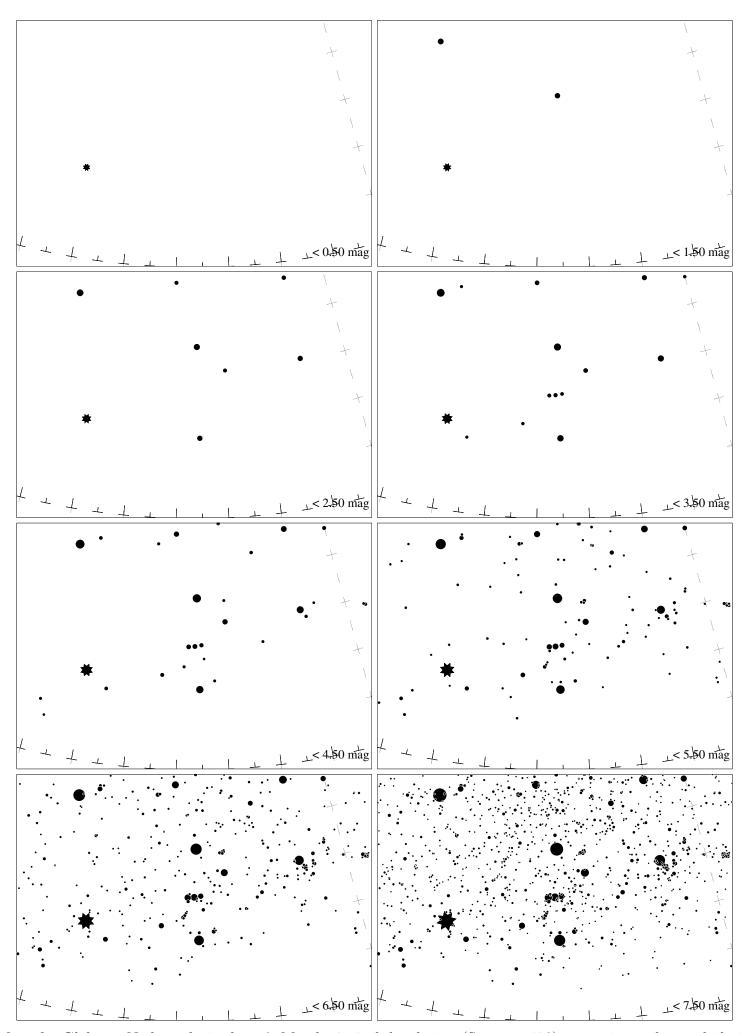
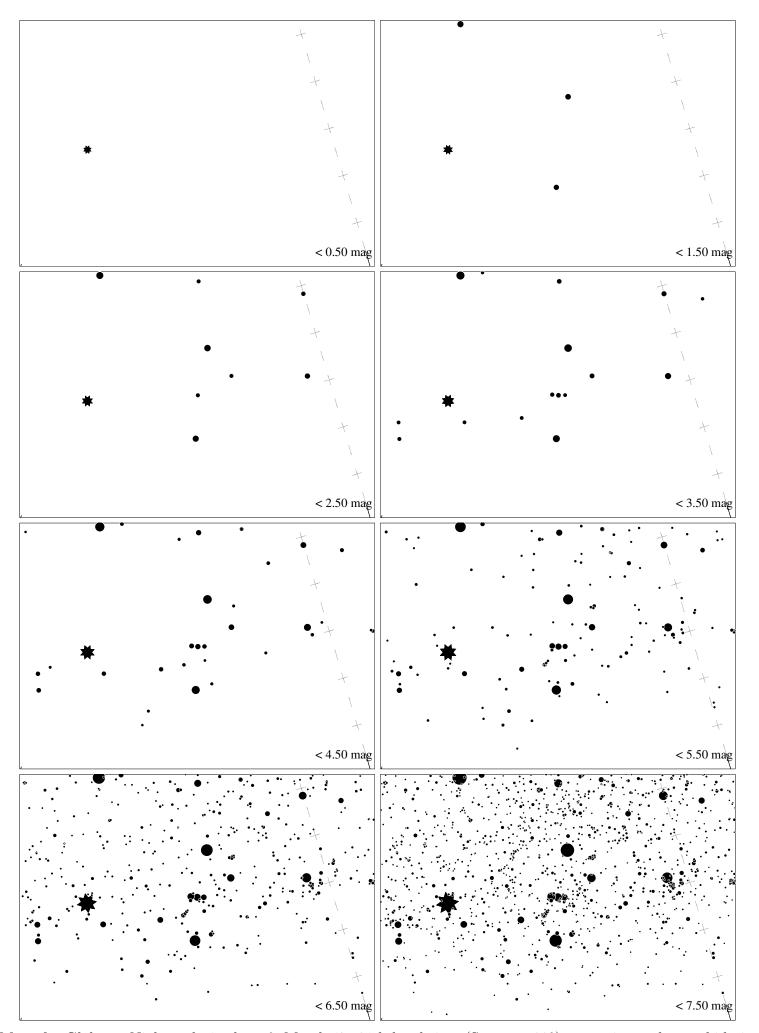


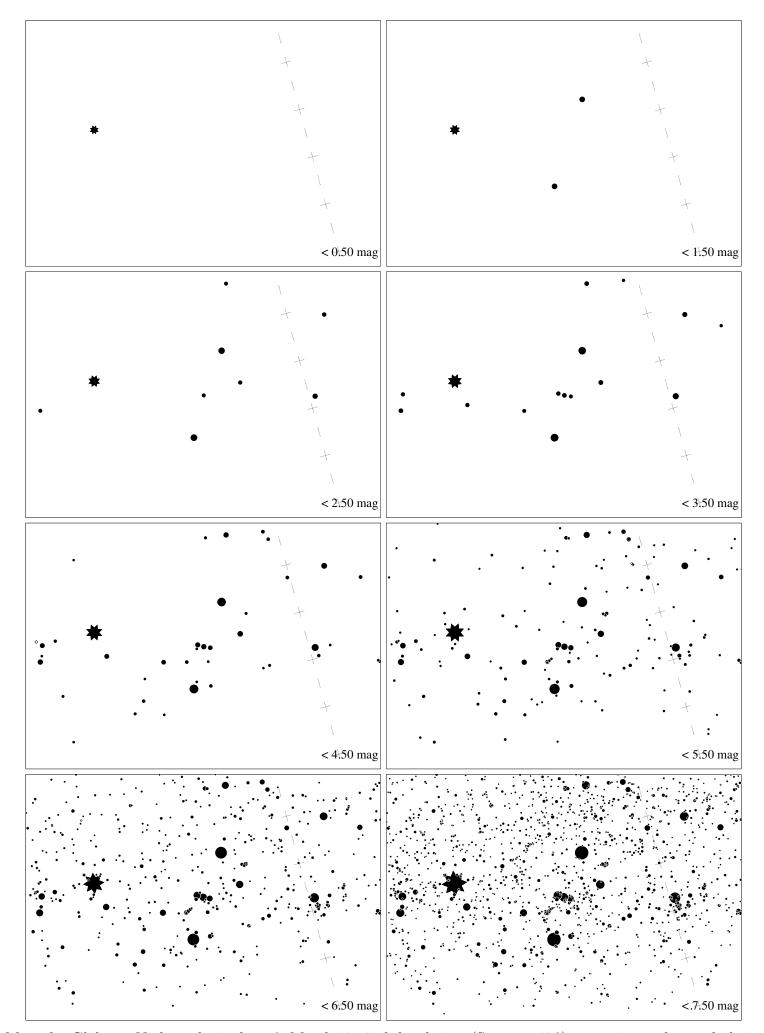
Maps for Globe at Night at latitude 60° , March 17, 21 h local time (Sun at -21°), assuming rather turbid air. Lines from N(E,S,W) to zenith shown (crosses each 10°). Orion's belt is 50° to the right from S, at 19° height. The brightest star is Sirius. Map vertical size is 50° . Jan Hollan, CzechGlobe



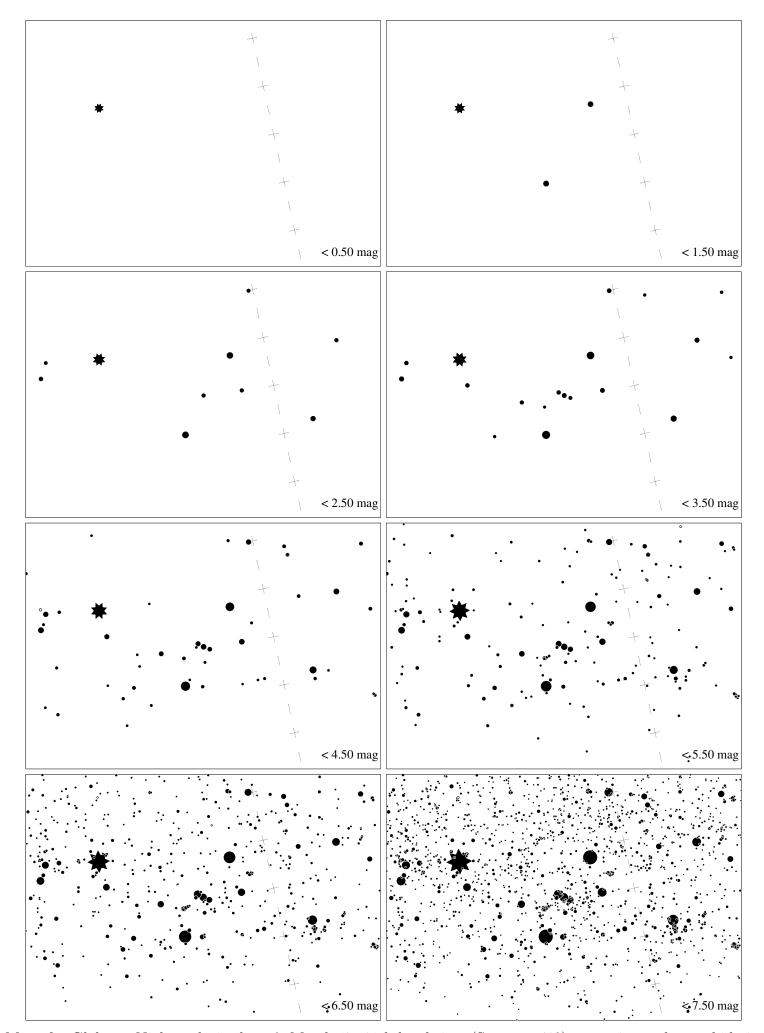
Maps for Globe at Night at latitude 50° , March 17, 21 h local time (Sun at -27°), assuming rather turbid air. Lines from N(E,S,W) to zenith shown (crosses each 10°). Orion's belt is 53° to the right from S, at 25° height. The brightest star is Sirius. Map vertical size is 50° . Jan Hollan, CzechGlobe



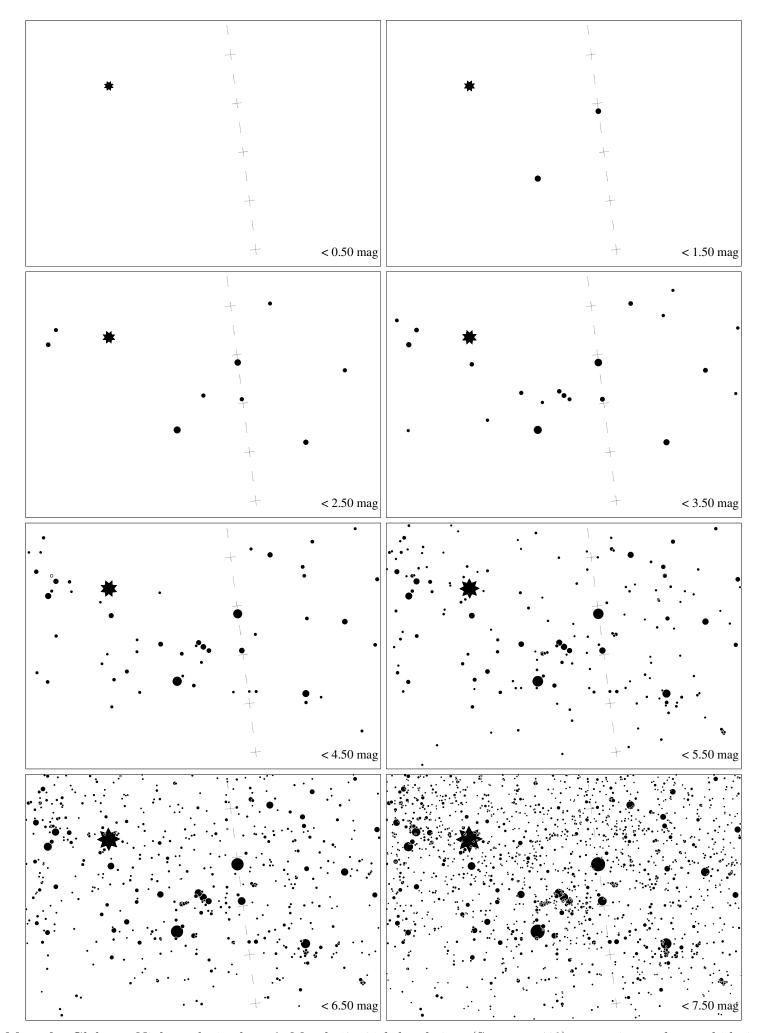
Maps for Globe at Night at latitude 40° , March 17, 21 h local time (Sun at -32°), assuming rather turbid air. Lines from N(E,S,W) to zenith shown (crosses each 10°). Orion's belt is 58° to the right from S, at 31° height. The brightest star is Sirius. Map vertical size is 50° . Jan Hollan, CzechGlobe



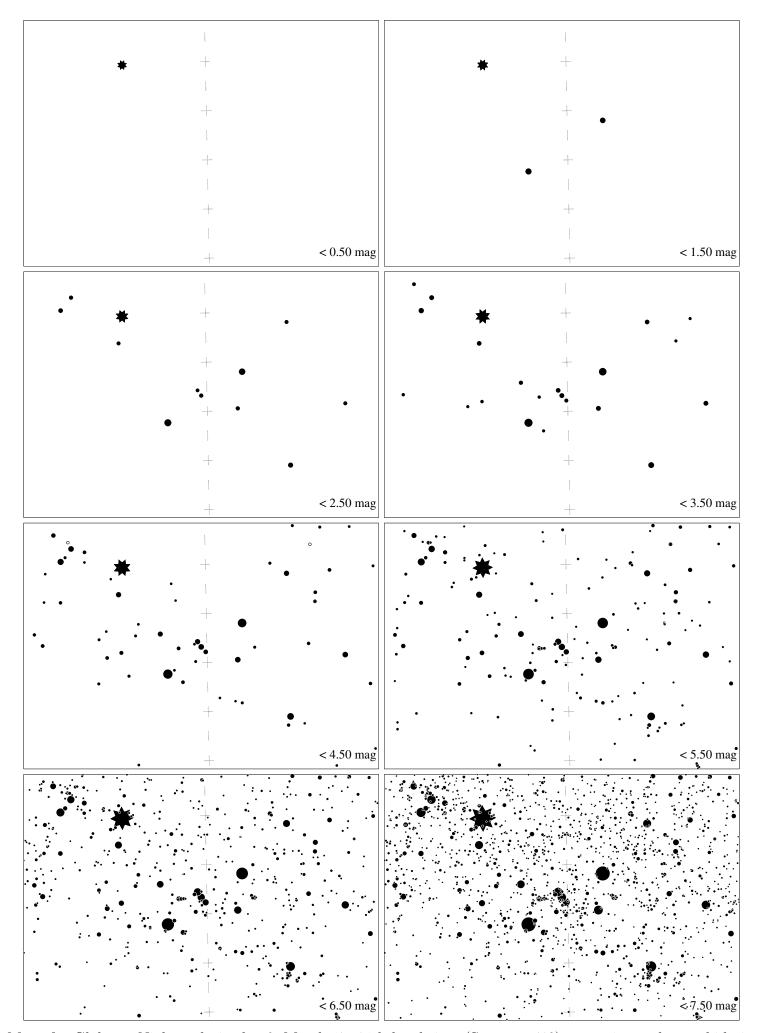
Maps for Globe at Night at latitude 30° , March 17, 21 h local time (Sun at -37°), assuming rather turbid air. Lines from N(E,S,W) to zenith shown (crosses each 10°). Orion's belt is 64° to the right from S, at 36° height. The brightest star is Sirius. Map vertical size is 50° . Jan Hollan, CzechGlobe



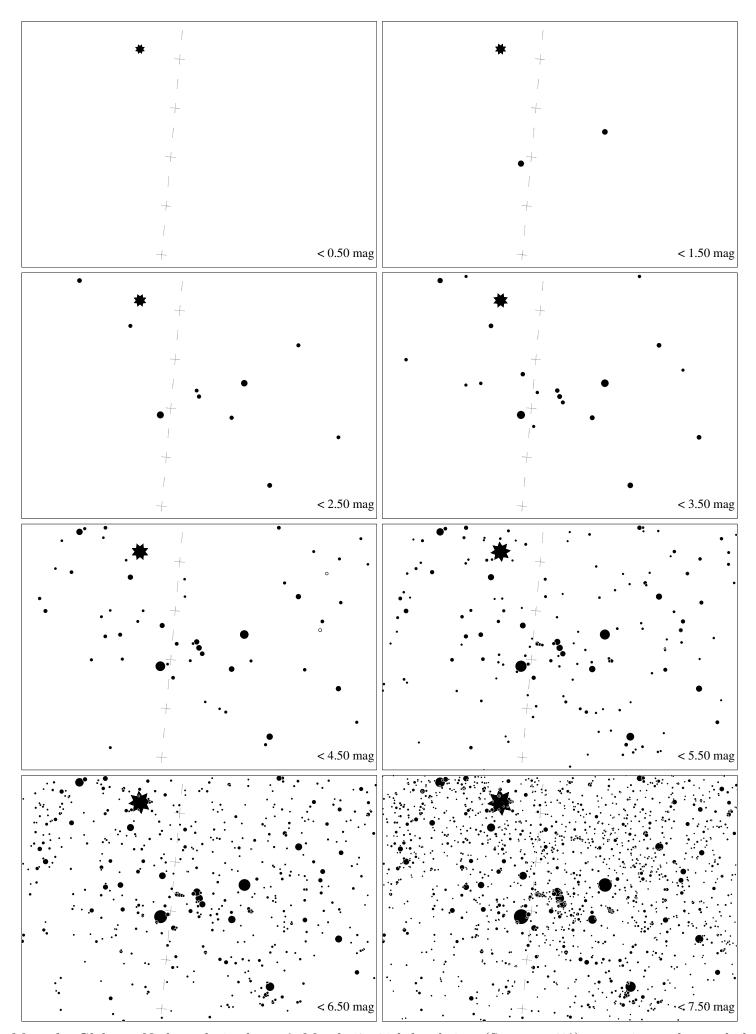
Maps for Globe at Night at latitude 20° , March 17, 21 h local time (Sun at -40°), assuming rather turbid air. Lines from N(E,S,W) to zenith shown (crosses each 10°). Orion's belt is 71° to the right from S, at 40° height. The brightest star is Sirius. Map vertical size is 50° . Jan Hollan, CzechGlobe



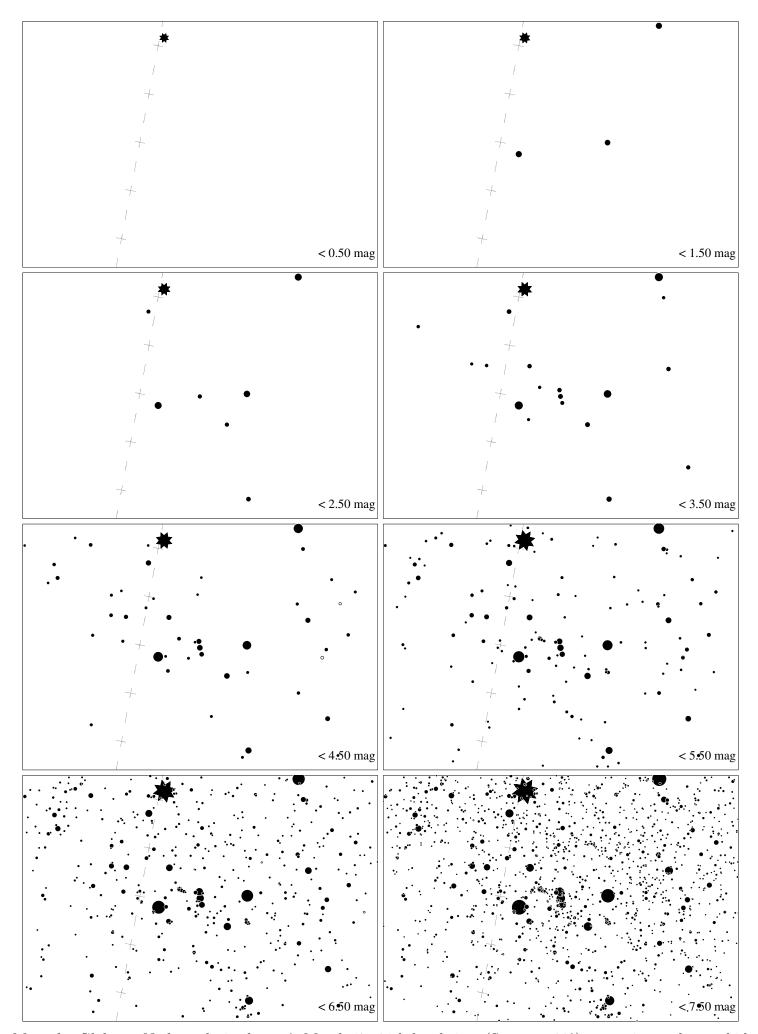
Maps for Globe at Night at latitude 10° , March 17, 21 h local time (Sun at -42°), assuming rather turbid air. Lines from N(E,S,W) to zenith shown (crosses each 10°). Orion's belt is 79° to the right from S, at 42° height. The brightest star is Sirius. Map vertical size is 50° . Jan Hollan, CzechGlobe



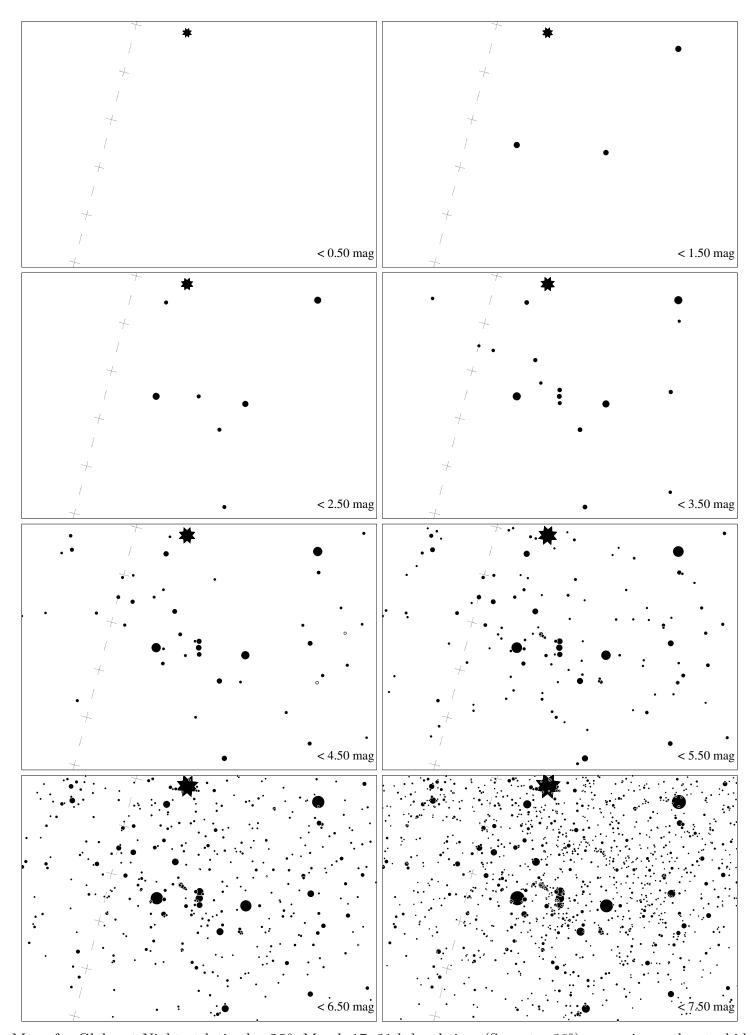
Maps for Globe at Night at latitude 0° , March 17, 21 h local time (Sun at -43°), assuming rather turbid air. Lines from N(E,S,W) to zenith shown (crosses each 10°). Orion's belt is 88° to the right from S, at 43° height. The brightest star is Sirius. Map vertical size is 50° . Jan Hollan, CzechGlobe



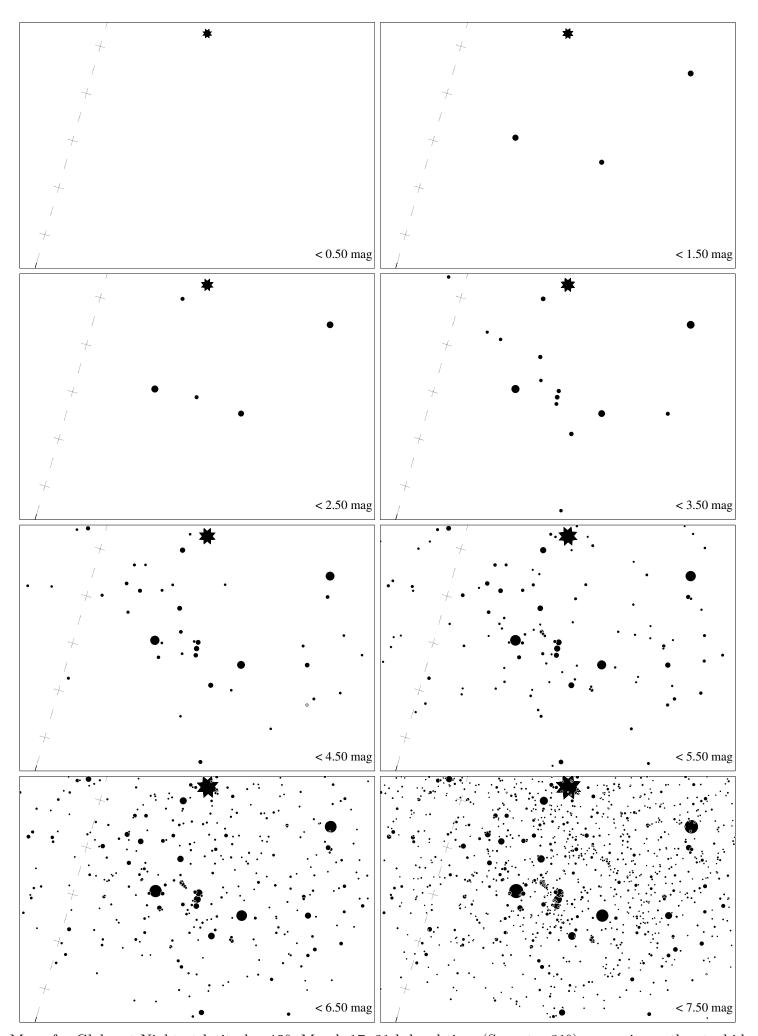
Maps for Globe at Night at latitude -10° , March 17, 21 h local time (Sun at -42°), assuming rather turbid air. Lines from N(E,S,W) to zenith shown (crosses each 10°). Orion's belt is 82° to the left from N, at 43° height. The brightest star is Sirius. Map vertical size is 50° . Jan Hollan, CzechGlobe



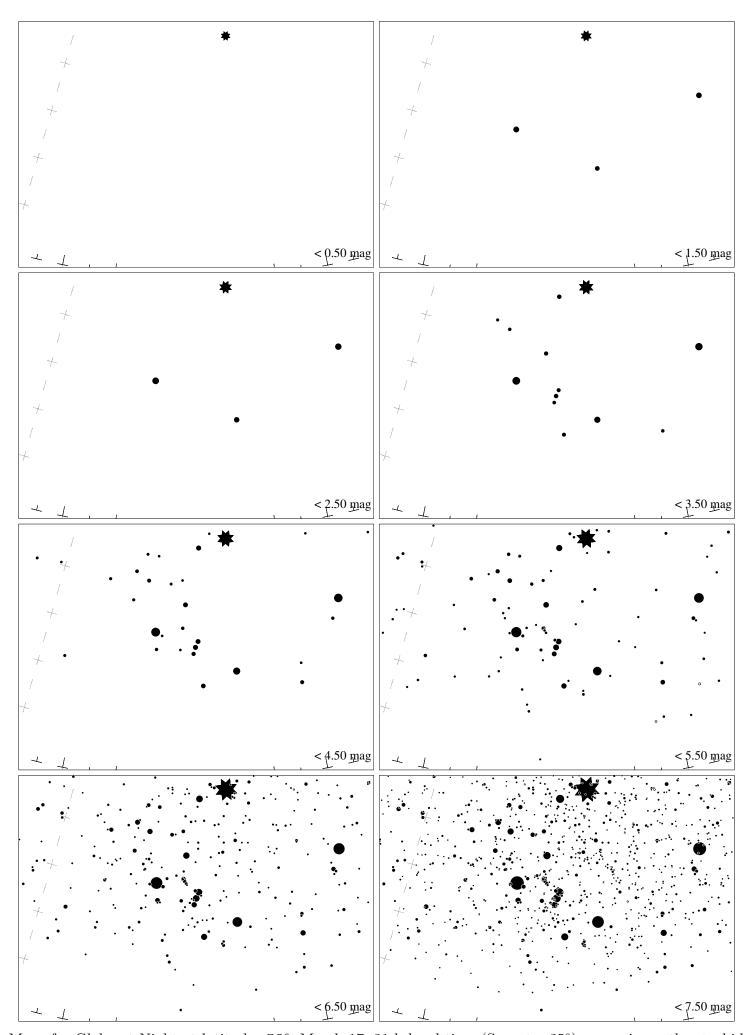
Maps for Globe at Night at latitude -20° , March 17, 21 h local time (Sun at -39°), assuming rather turbid air. Lines from N(E,S,W) to zenith shown (crosses each 10°). Orion's belt is 74° to the left from N, at 41° height. The brightest star is Sirius. Map vertical size is 50° . Jan Hollan, CzechGlobe



Maps for Globe at Night at latitude -30° , March 17, 21 h local time (Sun at -36°), assuming rather turbid air. Lines from N(E,S,W) to zenith shown (crosses each 10°). Orion's belt is 66° to the left from N, at 37° height. The brightest star is Sirius. Map vertical size is 50° . Jan Hollan, CzechGlobe



Maps for Globe at Night at latitude -40° , March 17, 21 h local time (Sun at -31°), assuming rather turbid air. Lines from N(E,S,W) to zenith shown (crosses each 10°). Orion's belt is 60° to the left from N, at 33° height. The brightest star is Sirius. Map vertical size is 50° . Jan Hollan, CzechGlobe



Maps for Globe at Night at latitude -50° , March 17, 21 h local time (Sun at -25°), assuming rather turbid air. Lines from N(E,S,W) to zenith shown (crosses each 10°). Orion's belt is 55° to the left from N, at 27° height. The brightest star is Sirius. Map vertical size is 50°. Jan Hollan, CzechGlobe